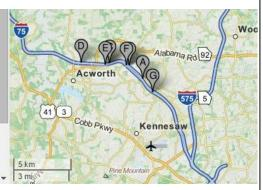
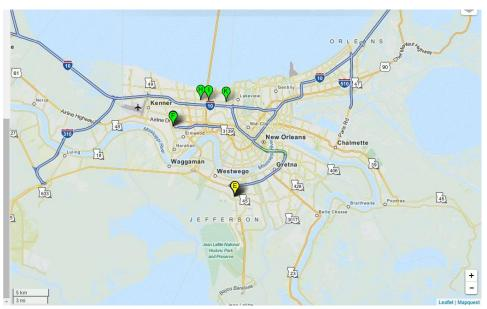


## **ITS Cloud Manager Software**

Fleet Management / QDS / Smart Work Zone Control

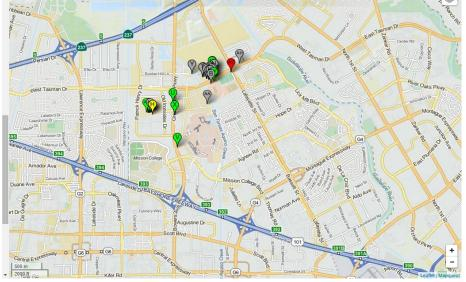
ID	Sign Description	G	Volt
A	I-75N Hickory Grov	1	
В	I-75N Woodstock R	1	
C	I-75N Priest Road	1	
D	I-75N Glade Road	1	
E	I-75S Hwy 92	1	
F	I-75S Woodstock Road	1	
G	I-75S Wade Green	1	

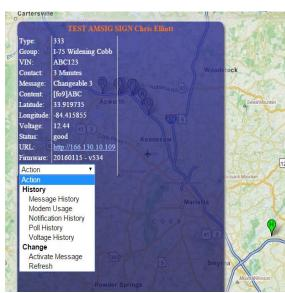




American Signal's ITS Cloud
Manager Software gives you
full control of your entire PCMS
fleet from a single screen.
Group your signs by job, by
user, or by territory. Assign
your own designations for quick
reference, or use the ID Amsig's
ITS Cloud Manager provides
you.

Auto-positioning via integrated GPS let's you know where your equipment is and the operational status of your signs. The simple color code system gives you an immediate idea about signs that need attention. Instant access to an individual sign provides diagnostic, positional, and display information.



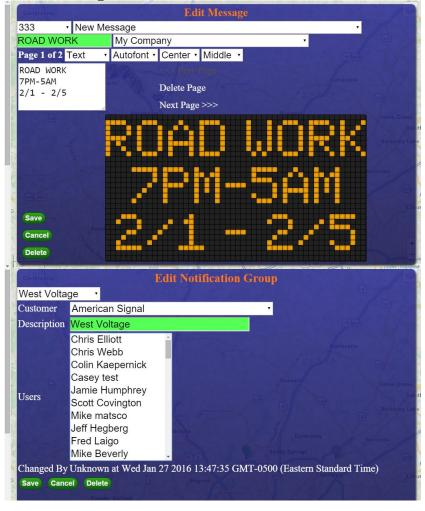






## **ITS Cloud Manager Software**

Fleet Management / QDS / Smart Work Zone Control



American Signal's ITS Cloud Manager Software provides simple and easy-to-navigate control screens for message creation, while also giving you a full range of functionality and customization.

Quickly and easily setup
Notification Groups to
immediately learn about
upcoming trailer voltage concerns
and unauthorized movements.

Let us manage your Queue Detection System to provide messages based on speed, volume, or occupancy. Smart Work Zone management has never been easier for you with Amsig's ITS Cloud Manager.

Rain Ball	Edit Speed Table	世界符 二 任务官
New Speed T	able •	
Name	QDS	
Enabled	<b>✓</b>	
Customer	American Signal	
Sign Type	333 · Canton	
Comparison	Speed •	
Sensor	T25 189 •	
Default Messa	ge 1 SLOW TRAFFIC BE PREPARED TO STOP	· /
Signs	I-75N Hickory Grove Road I-75N Woodstock Road I-75N Priest Road I-75N Glade Road	
Min 🕥 🏐	Message	Delete
3 10 F	RT LANE BLOCKED MP XXX KEEP LEFT	, X
Add Speed Bi		
Save Cance	Delete	Johns Creek 4



